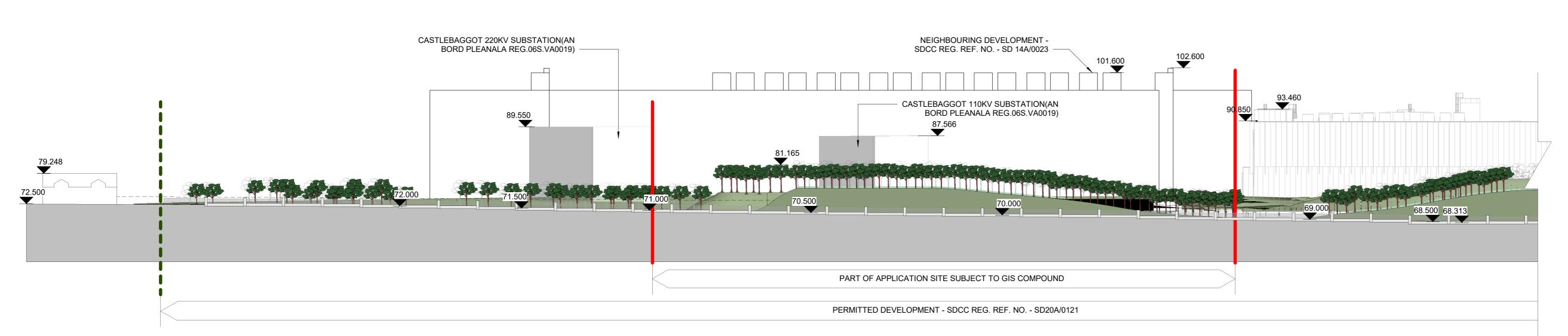
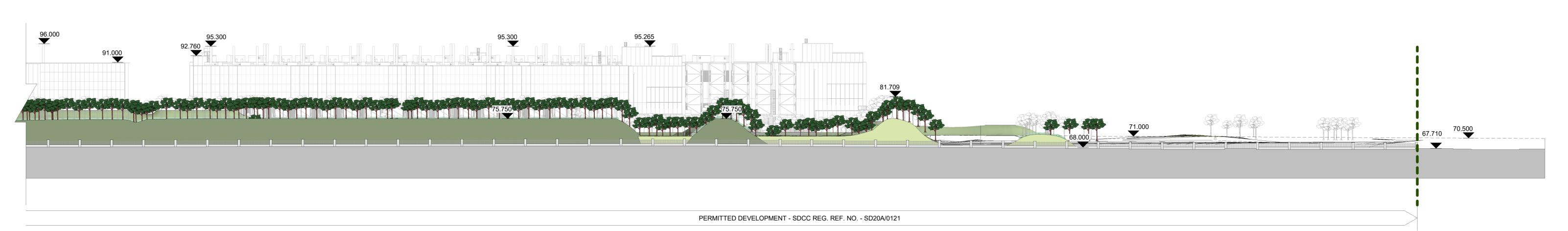


1 PERMITTED CONTIGUOUS ELEVATION - NORTH OVERALL 1: 1000



2 PERMITTED CONTIGUOUS ELEVATION - NORTH (A) 1:500



PERMITTED CONTIGUOUS ELEVATION - NORTH (B)1:500



Henry J Lyons

STRUCTURAL ENGINEER

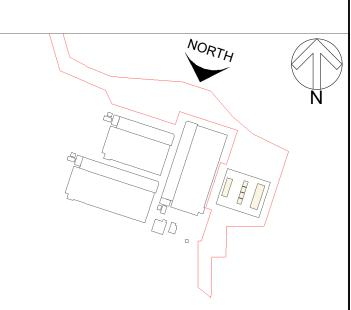
Clifton Scannell Emerson

Associates

HV Main Contractor



<u>LEDGEND</u>



CONTIGUOUS ELEVATION KEY PLAN

BOUNDARY OF PERMITTED
DEVELOPMENT - SDCC REG. REF. NO. SD20A/0121

OUTLINE OF THE SITE OF THIS
APPLICATION

NOTE:

PROJECT

authorised in writing '

Clutterland 110 kV GIS
Substation

Rev Drn Ckd Description Date
P04 BK ISSUED FOR 04/11/2020
PLANNING

CONFIDENTIAL INFORMATION: This drawing/document and all design, details, inventions or developments covered or derived thereby are confidential and the exclusive property of the owner (or its affiliates), which reserve all rights in the is drawing/document. Copying, reproduction, duplication, or distribution to a third party, in whole or in part, is forbidden unless expressly

STATUS: PLANNING

Drawn by Checked by Date 06/22/20

Scale (@ A0) Project number

As indicated

Drawing Title

Permitted - North Contiguous Elevations

Drawing Number

(Project Code-Originator-Volume-Level-Type-Role-Sheet no.) Revision

CLDHV-HJL-00-XX-DR-A-4101